

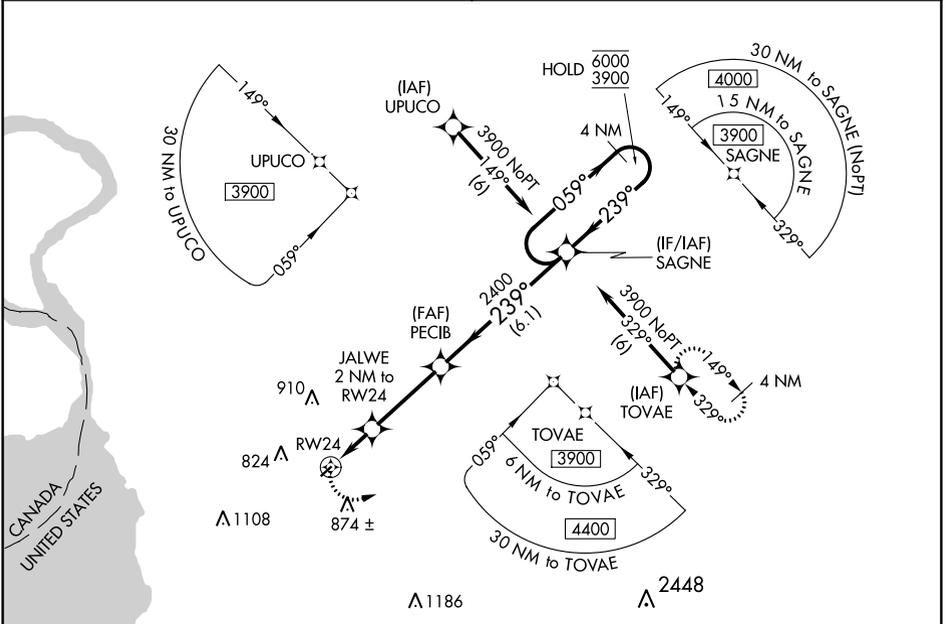
WAAS CH 42724 W24A	APP CRS 239°	Rwy Idg 2666 TDZE 670 Apt Elev 670
--	------------------------	---

RNAV (GPS) RWY 24

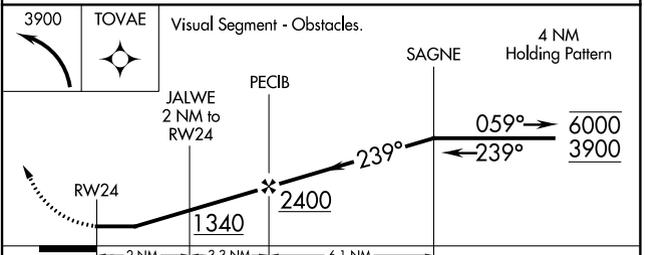
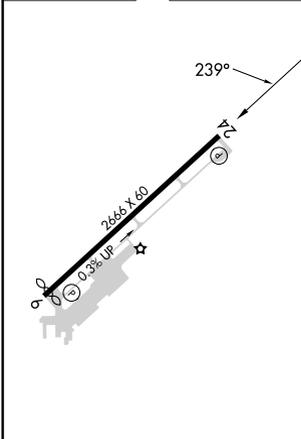
BUFFALO AIRFIELD (9G~~0~~)

RNP APCH.	<p>Procedure NA at night. Rwy 24 helicopter visibility reduction below 1 SM NA.</p> <p>NA Use Buffalo Niagara Intl altimeter setting.</p>	MISSED APPROACH: Climbing left turn to 3900 direct TOVAE and hold.
-----------	---	--

BUFFALO APP CON 126.15 263.125	UNICOM 122.975 (CTAF)
--	---------------------------------



ELEV 670	TDZE 670
----------	----------



CATEGORY	A	B	C	D
LP MDA	1160-1	490 (500-1)	NA	
LNAV MDA	1160-1	490 (500-1)	NA	

NE-2, 22 FEB 2024 to 21 MAR 2024

NE-2, 22 FEB 2024 to 21 MAR 2024

WAAS CH 99724 W06A	APP CRS 059°	Rwy Idg TDZE Apt Elev	2598 670 670
--	------------------------	-----------------------------	---

RNAV (GPS) RWY 6

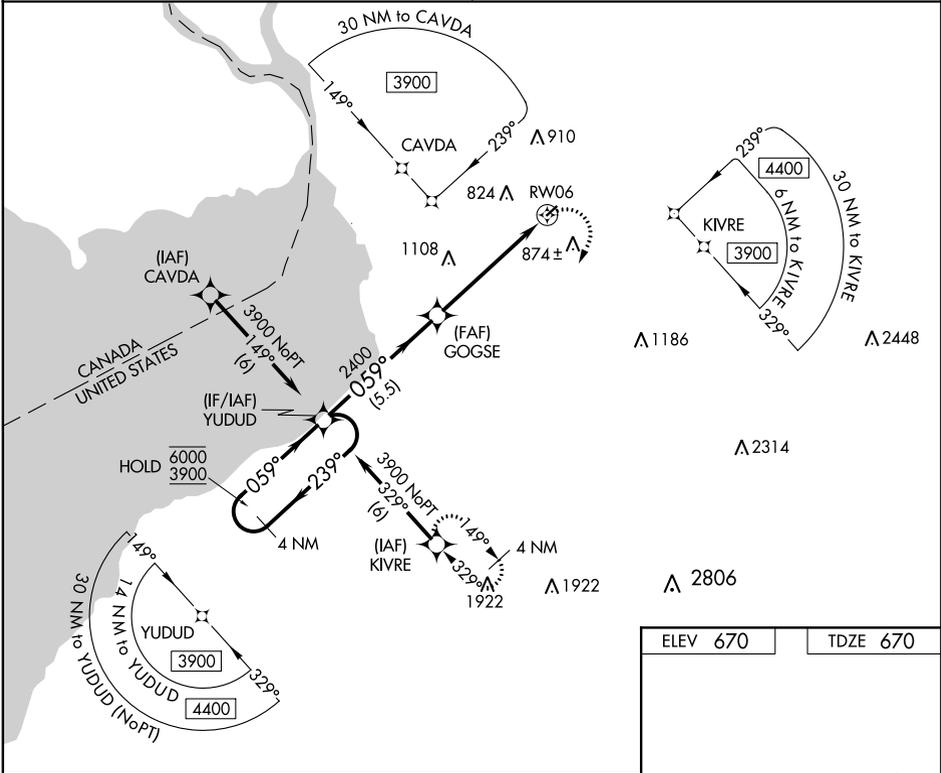
BUFFALO AIRFIELD (9G~~0~~)

RNP APCH.

Procedure NA at night. Rwy 6 helicopter visibility reduction below 1 SM NA.
Use Buffalo Niagara Intl altimeter setting.

MISSED APPROACH: Climbing right turn to 3900 direct KIVRE and hold, continue climb in hold to 3900.

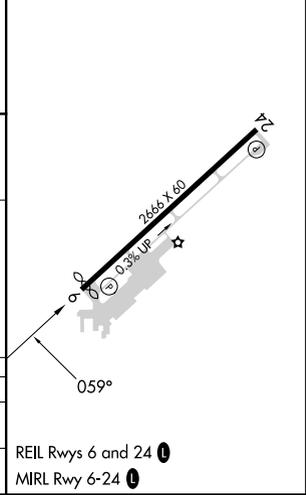
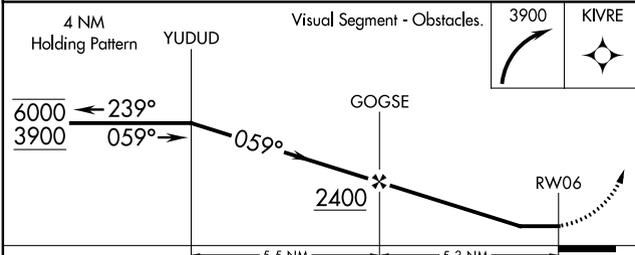
BUFFALO APP CON 126.15 263.125	UNICOM 122.975 (CTAF) 0
--	-----------------------------------



NE-2, 22 FEB 2024 to 21 MAR 2024

NE-2, 22 FEB 2024 to 21 MAR 2024

ELEV 670	TDZE 670
----------	----------



CATEGORY	A	B	C	D
LP MDA	1180-1	510 (600-1)		NA
LNAV MDA	1180-1	510 (600-1)		NA